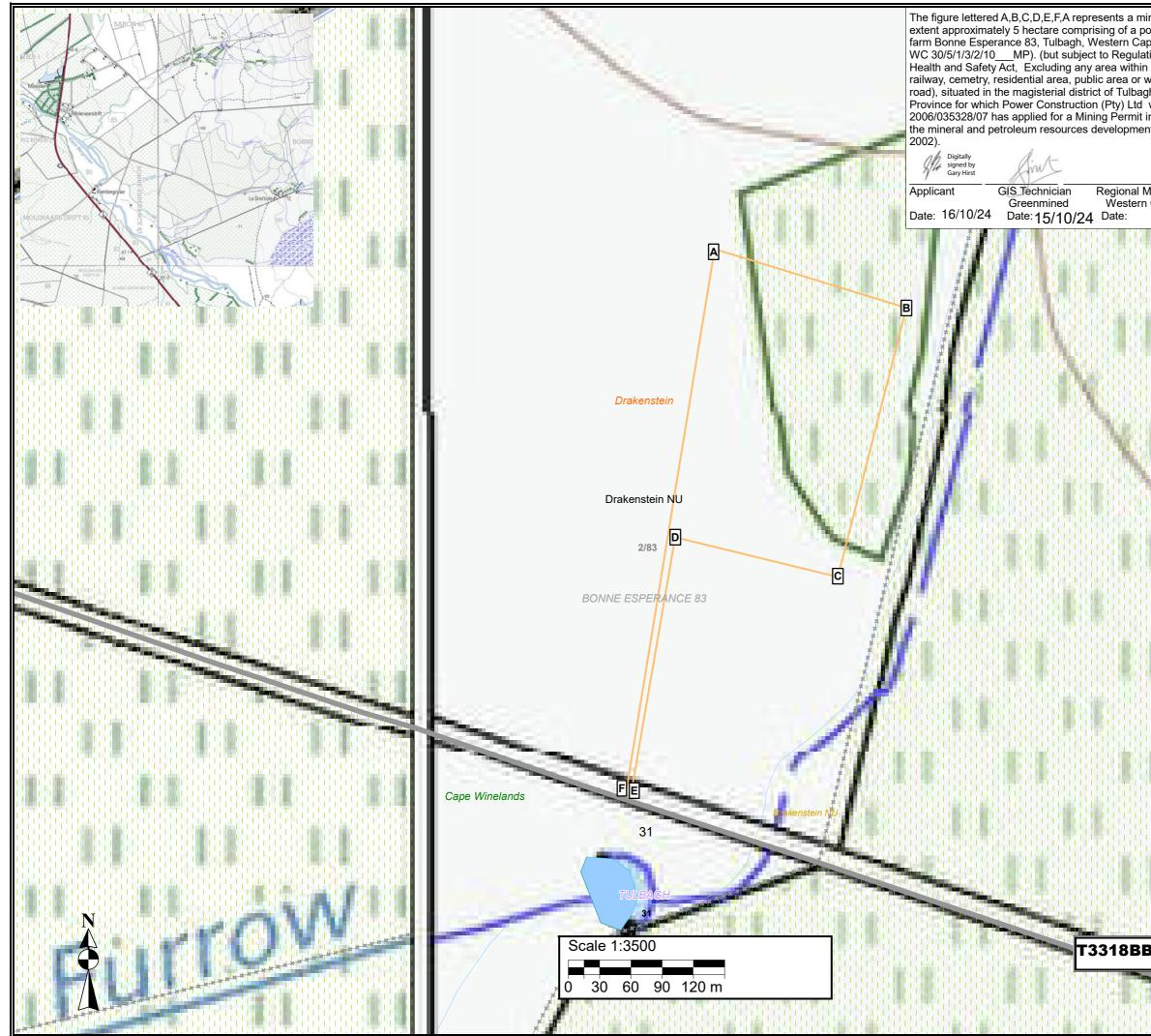
PROPOSED SILTY SAND AND QUARTZITIC SANDSTONE PEBBELS MINE ON A PORTION OF PORTION 2 OF THE FARM BONNE ESPERANCE 83, TULBAGH, WESTERN CAPE PROVINCE

DEPARTMENTAL REFERENCE NUMBER WC30/5/1/3/2/10352MP

PROOF OF PUBLIC PARTICIPATION PROCESS ACHIEVED UP TO 22 NOVEMBER 2024



REGULATION 2.2 MAP



hining permit area in portion of portion 2 the ape Province (Reference: ation 17 of the mine n 100 metres of any within 100m of a public ligh, Western Cape with Registration no in terms of section 27 of ent act, 2002 (act 28 of Manager n Cape Region	Legend Inland water DAM River NON-PERENNIAL CENTER LINE Roads OTHER ACCESS Vegetation CULTIVATED LAND Administrative regions - Tulbagh Farm portions A Parent farms Ward No. 31 District Municipality: Cape Winelands Drakenstein Local Municipality Mining Permit Area
	Proposed mining area coordinates: A3,224949*S19,003066*E B-3,222442*S19,0005048*E B-3,222442*S19,002066*E B-3,222443*S19,002215*E F-3,229643*S19,002215*E F-3,229643*S19,002215*E F-3,229643*S19,002215*E F-3,229643*S19,002215*E F-3,229643*S19,002215*E F-3,229643*S19,002215*E F-3,229643*S19,002215*E F-3,229816*S19*0*11,045*E B33*1329,816*S19*0*11,045*E S3*13'29,816*S19*0*11,045*E Mining permit application area: b Client:
B&3319AA	Consultant:
	envi

NOTICE OF INTEND TO DEVELOP SUBMITTED TO THE DEPARTMENT OF WESTERN CAPE HERITAGE ON 11 NOVEMBER 2024



APPLICATION FORM NOTIFICATION FOR INTENT TO DEVELOP (NID) Section 38(1) and Section 38(8)

Completion of this form is required by Heritage Western Cape for the initiation of all impact assessment processes under Section 38 (1) & (8) of the National Heritage Resources Act (NHRA).

As per Section 38(1)(e) of the NHRA, submission of the NID must be initiated at the earliest stage of development. Should the development trigger any other legislation, practitioners may submit the NID without formal submission to other statutory bodies in order to comply with the NHRA.

This form is to be read in conjunction with the HWC Notification of Intent to Develop, Heritage Impact Assessment, (Pre-Application), Basic Assessment Reports, Scoping Reports and Environmental Impact Assessments.

All sections of the form must be completed in order to deem the application to be complete.

Making an incorrect statement or providing incorrect information may result in all or part of the application having to be reconsidered by HWC in the future, or submission of a new application.

HERITAGE WESTERN CAPE REFERENCE NO., AS PROVIDED DURING SCRUTINY:

HWC24110808

SECTION A

APPLICATION MADE IN TERMS OF:

Section 38(1) of the NHRA (This development will not require a NEMA application)

Section 38(8) of the NHRA (This development requires an application with another authority)

Amendment of approved Site Development Plan (SDP) for endorsement. Endorsements are only reviewed upon submission of an assessment by the heritage practitioner confirming heritage design indicators as approved are not compromised by the revision

Advice in terms of Section 38(1)

APPLICABILITY OF OTHER LEGISLATION:

Specify the authorised department that makes the final decision in terms of NEMA (National Environmental Act.), i.e. Department of Mineral Resources, Department of Environmental Affairs and Development Planning Western Cape, Department of Forestry, Fisheries and Environment etc.: ______Department of Mineral Resources_____

Erfenis Wes-Kaap

Reference number of authority / government department: _______not yet available

Present phase at which the process with that authority stands: ______ pre-application phase



PREVIOUS HWC APPLICATIONS APPLICABLE TO THE SITE AND OR DEVELOPMENT

Provide details of any previous applications submitted to HWC on the site.

HWC Reference No.	NHRA Section	Summary of Proposal	Application Status (Approved, Not Approved, Pending)	Permit / Record of Decision Date

SECTION B

DETAILS OF SITE, PROPERTY OR PLACE

Physical address or Location (e.g., of the R44): Off R44_

Erf or Farm Name and No. (including the name of the site): Portion 2 of BONNE ESPERANCE 83

Coordinates for logical center point (WGS84): _____S33° 13' 33.85" E19° 00' 13.00"____

Town: _between Gouda and Saron__ District / Municipality: Tulbagh District/Drakenstein Municipality

Property Extent: <u>553.39 ha</u> Current land Use: <u>agriculture</u>

Current zoning: ______agriculture

Predominant land uses of surrounding properties: ______ agriculture

IO MVO

SECTION C

APPLICANT / AUTHORISED AGENT - Details of person to receive Record of Decision

Name: <u>Gary Hirst</u>

Signature:

Company: Power Construction (Pty) Ltd.

Address and postal code: Cnr. Strand (R102) and Wimbledon Roads, Blackheath, 7580

Cellular phone number: 0823016989

E-mail: <u>nbezuidenhout@powergrp.co.za</u>

Digitally signed by Gary Hirst

__ Date: <u>18 November 2024</u>



	176
4	1. 10
200 c	. 192
E, ITA INPAVES	
Erterne	
Haritage	

REGISTERED OWNER OF PROPERTY

1999/002098/07

Name: A J du Plessis Baerdary (Edma) Bph

Identity number of applicant: 7006165080086~

Address and postal code: ____

Cellular phone number: 0845155678

E-mail: andredup 7004 @ genail. com.

Declaration: I, <u>A J du Plessis</u> am fully aware of this application and accept its contents and declare that I intend to undertake the actions as proposed in this application.

024 Date: Signatur

SECTION D

DETAIL OF PROPOSED DEVELOPMENT

Provide a full description of the nature and extent of the proposed development.

Power Construction (Pty) Ltd Intents to applied for a mining permit to mine 5 ha of a portion of portion 2 of the farm Bonne Esperance 83, Tulbagh, Western Cape Province.

The proposed mining footprint will be 5 ha and will be developed over an undisturbed area of the farm occasionally used for agriculture. The mining method will make use of loading insitu material by means of earth moving equipment. The material will be loaded and hauled to the mobile crushing / screening plant where it will be screened to various sized stockpiles and transported to clients via tipper trucks. The silty sand and quartzitic sandstone pebbels will be stockpiled until it is transported from site. All mining related activities will be contained within the approved mining permit boundaries.

The proposed mining area is approximately 5 ha is extent and the applicant, intents to win material from the area for at least 2 years with a possible extension of another 3 years. The silty sand and quartitic sandstone pebbels to be removed from the borrow pit will be used for construction industry in the vicinity by providing material to the Berg and Zen Wind Farm projects and other related and non-related projects in the area. The proposed borrow pit will therefore contribute to the upgrading / maintenance of infrastructure and building contracts in and around the Gouda / Tulbagh area.

The mining activities will consist out of the following:

- The mining activities will consist out of the following:
- Stripping and stockpiling of topsoil;
- Excavating / Loading of insitu material;
- Stockpiling and transporting;
- Sloping and landscaping upon closure of the site; and replacing the topsoil and vegetation the disturbed area.

The mining site will contain the following:

- Excavating / loading equipment;
- Earth moving equipment;

Form B – Section 38 Notification of Intent to Develop (NID) - April 2023

Page 3 of 8



- Access Roads;
- Site office (Container);
- Site vehicles;
- Parking area for visitors and site vehicles;
- Ablution facilities (Chemical toilet).

The proposed project will not require any additional electricity connections, as power will be supplied, when needed, by generators. All diesel storage will be below the threshold as mentioned in the EIA regulations of the National Environmental Management Act, 1998 (Act No 107 of 1998) as amended.

Access to the proposed mining area will be via the and existing gravel road of the R44. An entrance road (250m) and internal/haul roads will be constructed to access the mining area.

Haul roads will be extended as the open cast mining progress and will be rehabilitated as part of the final reinstatement of the area. Trucks delivering the materials to the destinations will make use of the R44.

Any water required for the implementation of the project will be bought and transported to site.

DEVELOPMENT DETAILS - Indicate which sections of the NHRA, or other legislation which requires a NID

PLEASE TICK THE APPROPRIATE BOX

Section 38(1)(a) Construction of a road, wall, powerline, pipeline, canal or other similar form of linear development or barrier over 300m in length.

Section 38(1)(b) Construction of a bridge or similar structure exceeding 50m in length.

Section 38(1)(c) Any development or activity that will change the character of a site:

(i) exceeding 5 000m ² in extent.
(ii) involving three or more existing erven or subdivisions thereof.
 (iii) involving three or more erven or divisions thereof which have been consolidated within the past five years.
*If (i), (ii) and/or (iii) are marked above, describe how the development will change the character of th site
 Section 38(1)(d) Rezoning of a site exceeding 10 000m ² in extent.



Х

Other triggers e.g., in terms of other legislation (NEMA, etc.) – Describe the details:

____Under NEMA the proposed mining application needs to be authorised through a Badic Assessment process._____

ESTIMATED CONSTRUCTION COST AND/ OR VALUE OF DEVELOPMENT UPON COMPLETION: R

SECTION E

PROVIDE A SHORT HISTORY OF THE SITE, PROPERTY OR PLACE - Include sources where applicable

Saron began as a mission station in the mid-19th century. The Reverend JH Külpmann started the mission station on a farm called De Leeuwenklip in 1846 and six years later it fell under the control of the Rhenish Mission Society with a church inaugurated one year later (Fransen, 2006).

Gouda does not feature in Fransen's (2006) list of towns originating prior to 1900 and a map of the south-western Cape dating from circa 1902 shows nothing in the vicinity of Gouda. The town started on a farm named Gouda and various origins of the name have been suggested. All share the notion of the word being Khoekhoen. It may have been from a word meaning "antelope" or "honey kloof" (Western Cape Tourism, 2007). The former meaning is also mentioned by Nienaber and Raper (1977) who mention the use of the "Bushman Rock" as a lookout point to scan the area for antelope to hunt. Other sources point towards a meaning along the lines of a dirty road or one with dung or faeces on it. They are certain, however, that the name does not relate to the town of that name in the Netherlands.

A precise date for the beginnings of the settlement at Gouda is unknown but it initially served as a railhead for Porterville until the new line linking Porterville with Riebeek West through Hermon was constructed in 1929 (Siyabona Africa Travel, 2008). Prior to this the settlement was known as Porterville Road. While all of the northern part of the town is relatively recent, a number of the houses in the southern part are likely more than 60 years of age and thus included as protected heritage.

In recent years the town has b<mark>een used as</mark> a centre for fruit packing with a large ware<mark>house having been built in the eastern part.</mark>

Portion 2 of Bonne Esperance 83 was subdivided off in 1953 and registered in 1955.

ANTICIPATED IMPACTS ON HERITAGE RESOURCES

Section 3 of the NHRA sets out the following categories of heritage resource as forming part of the national estate. Please indicate the known presence of any of these by checking the box alongside and then providing a description of each occurrence, including nature, location, size, type

Failure to provide sufficient detail or to anticipate the likely presence of heritage resources on the site may lead to a request for more detailed specialist information.

IDENTIFICATION OF ALL HERITAGE RESOURCES ON THE SITE, PROPERTY OR PLACE AND ITS ENVIRONMENTS

Please indicate where applicable:

X	Places, buildings, structures, and equipment of cultural significance: Description of Heritage Resource: The historical core (mission station) of Saron is more than 4 km from the site. There are a number of historical structures there and in the village to the north.
	Descriptions of Heritage Impact: No impacts expected.



	Places to which oral traditions are attached or which are associated with living heritage: Description of Heritage Resource: n/a
	Descriptions of Heritage Impact: n/a
	Places to which oral traditions are attached or which are associated with living heritage: Description of Heritage Resource: n/a
	Descriptions of Heritage Impact: n/a
X	Historical settlements and townscapes: Description of Heritage Resource: The historical core (mission station) of Saron is more than 4 km from the site. Descriptions of Heritage Impact: No impacts expected.
X	Landscapes and natural features of cultural significance: Description of Heritage Resource: The mountains immediately east of the site are a visually significant landscape component.
	Descriptions of Heritage Impact: The development is small and temporary so will not have any significant impact on the landscape.
	Geological resources of scientific or cultural significance: Description of Heritage Resource: n/a Descriptions of Heritage Impact: n/a
X	Archaeological resources – Incl. archaeological sites and material, rock art, battlefields, and wrecks etc.: Description of Heritage Resource: Archaeological material in the form of Early Stone Age artefacts was present on the site. However, the artefact density was far lower than expected, considering that sufficient material was present on the wind farm site to the south to justify mitigation work. Just eight artefacts were seen on the site (all illustrated in the supporting document).
	Descriptions of Heritage Impact: No significant impacts expected.
X	Palaeontological resources – i.e., fossils, geological formations etc.: Description of Heritage Resource: Because the site is shown as largely unknown sensitivity, a palaeontological statement was obtained to inform this NID. Prof. Marion Bamford notes that "the project footprint lies on the Quaternary sand and terrace gravels and on the phyllites, schist and greywacke of the Porterville Formation of the Malmesbury Group." She continues that "the Malmesbury Group rocks have been metamorphosed by pressure and uplift so if they had originally contained any fossils they would have been destroyed."
	The mining will target the unconsolidated surficial materials. Of these, Bamford notes "the overlying mantle of sands, gravels and alluvium were eroded from the surrounding rocks and deposited in low-lying or catchment areas. Such mobile materials do not preserve fossils because low energy, fine-grained, oxygen-excluded materials are required to preserve organic material."
	Descriptions of Heritage Impact: No significant impacts expected. No significant impacts expected.

Г



Graves and burial grounds – e.g.: ancestral graves, graves of victims of conflict, historical graves, cemeterie	
etc.:	
Description of Heritage Resource: n/a	
Descriptions of Heritage Impact: n/a	
 Sites of significance relating to the history of slavery in South Africa:	
Description of Heritage Resource: n/a	
Descriptions of Heritage Impact: n/a	
Other heritage resources:	
Description of Heritage Resource: n/a	
Descriptions of Heritage Impact: n/a	

PROVIDE A SUMMARY OF THE ANTICIPATED IMPACTS ON HERITAGE RESOURCES

No significant impacts are expected.

SECTION F

RECOMMENDATION

Yes

In your opinion, do you believe that a Heritage Impact Assessment (HIA) is required?

Specialist studies to be provided as part of the HIA:

х

No

Architectural (i.e., fabric analysis, historical analysis, material analysis etc.)
Archaeological Impact Assessment
 Paleontological Impact Assessment
Townscape Assessment
Cultural Assessment
Social Historical Study
Visual Impact Assessment
Other:



Recommendations made by:_____Dr Jayson Orton____

Capacity: Archaeologist and Heritage Consultant

PLEASE NOTE

Any further studies which HWC requires should be submitted in the form of a single, consolidated report with a single set of recommendations. Specialist studies must be incorporated in full, either as chapters of the report, or as annexures thereto.

Please refer to the Guidelines for Heritage Impact Assessments required in terms of Section 38 of the National Heritage Resources Act (25 of 1999).

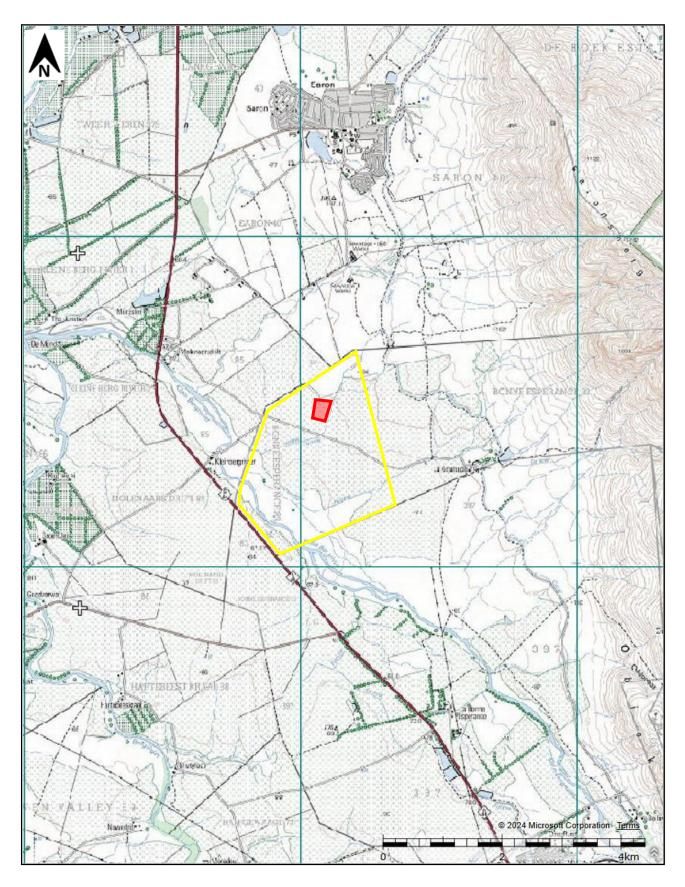
Applications are considered to be public documents and are open to public scrutiny. Should you wish for your application to be kept confidential, please motivate your request on a separate sheet attached to your application form.

For applications that are granted confidentiality, this confidentiality will be limited to one year (12 months).

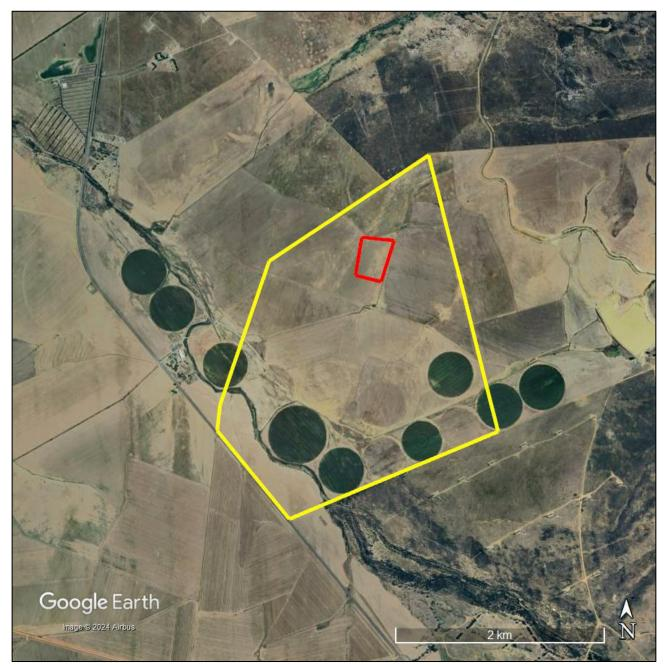
applications that are granted confidentiality, this confidentiality will be limited to one year (12 months).



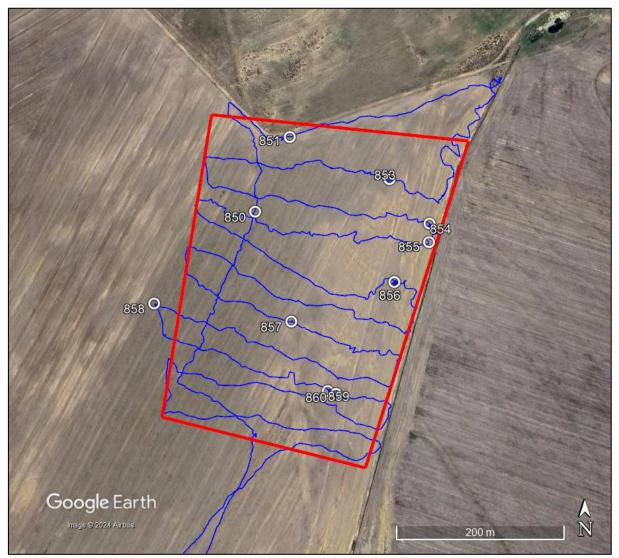
NID supporting document: proposed borrow pit on Portion 2 of Bonne Esperance 83, Tulbagh



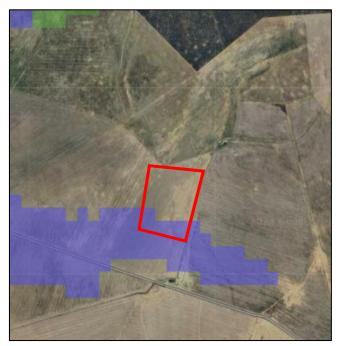
Extract from 1:50 000 mapsheets 3318BD and 3319AC showing the location of the site (red shaded polygon) and farm portion (yellow polygon).



Aerial view showing the study area (red polygon) and farm portion (yellow polygon) and their surrounding rural context. Note the wind farm just to the southeast.



Aerial view of the study area (red polygon) showing field survey tracks (blue lines) and the locations of stone artefacts (white numbered circles).



Extract from the SAHRIS Palaeosensitivity map showing the study area to be of unknown (clear) and low (blue shading) palaeontological sensitivity.



1955 aerial photograph (371_007_05144) showing that the farm road to the south of the site has been realigned and additional area has been ploughed to the north of the site. Otherwise the general character of the area is much the same as it is today.

Site photographs (05 November 2024)



Looking north from just south of the edge of the study area.



Looking towards the southeast from the northern edge of the study area. The neighbouring Gouda Wind Energy Facility is visible in the background.



Looking south in the eastern part of the study area.



Looking west through the centre of the study area.



Looking northeast from the R44 towards the study area which is located 2.1 km from this point.

Archaeological finds

854 A Weathered quartzite core



855 A quartzite flake and a core



856 A quartzite core



857 A weathered quartzite core



858 A weathered quartzite flake used as a core



860 A heavily weathered quartzite core or handaxe (left)

859 A quartzite core (right)

LAND CLAIM LETTER RECEIVED ON 05 NOVEMBER 2024



OFFICE OF THE REGIONAL LAND CLAIMS COMMISSIONER: WESTERN CAPE 1st and 2nd floors, 14 Long Street, Cape Town, 8000 | Private Bag X9163, Cape Town, 8000 Tel: (021) 409 0300 | Fax: (021) 418 0205

Your Ref: Power Construction (Pty) Ltd Our Ref: Maroeda Johnson Ref:12/1/R

05th November 2024

Department Mineral Resources & Energy Private Bag x9 Roggebaai 8012

LAND CLAIM ENQUIRIES: PORTION OF PORTION 2 BONNE ESTERANCE NO. 83 DISTRICT TULBAGH

Thank you for your letter dated 28th October 2024

We confirm that as at the date of this letter no land claims appear on our database of **PORTION OF PORTION 2 BONNE ESTERANCE NO. 83 DISTRICT TULBAGH.** This includes the database for claims lodged 31 December 1998 and those lodge between 1 July 2014 and 28 July 2016. Whilst the Commission takes reasonable care to ensure the accuracy of the information it provides, there are various factors that may be beyond the Commission's control, particularly relating to claims that have lodged but not yet been gazetted such as:

- Some Claimants referred to properties they claim dispossession of rights in land against using historical properties descriptions which may not match the current property description; and
- Some Claimants provided the geographic descriptions of the land they claim without mentioning the particular property they claim dispossession of rights in land against.
- The Commission can therefore not accept any liability whatsoever if through the process of further investigation of claims it is found that there is in fact a land claim in respect of the above property.

PORTION OF PORTION 2 BONNE ESTERANCE NO. 83 DISTRICT TULBAGH

If you are aware of any change in the description of the above property after 19 June 1913 kindly supply us with such description so to enable us to do a further search.

Kind Regards

Dr Wayne Alexander Chief Director: Restitution Support: RLCC (Western Cape)

EXAMPLE OF ADVERT PLACED IN THE WITZENBERG HERALD NEWSPAPER ON 15 NOVEMBER 2024

NOTICE OF MINING PERMIT APPLICATION

Notice in terms of the Mineral and Petroleum Resources Development Act, 2002 (Act No 28 of 2002) (MPRDA), the National Environmental Management Act, 1998 (Act 107 of 1998) (NEMA), and the Environmental Impact Assessment Regulations 2014 (as amended), that Power Construction (Pty) Ltd applied for:

- environmental authorization to extract silty sand quartzitic sandstone pebbles from Portion 2 of the Bonne Esperance Farm 83 in Tulbagh, Western Cape Province
- a mining permit in terms of Section 27 of the Mineral and Petroleum Resources Development Act, 2002 (Act No 28 of 2002) to the Department of Mineral Resources.
- a possible water authorisation in terms of the National Water Act, 1998 (Act No 36 of 1998).

The proposed mining operation spans approximately 5 hectares over an undisturbed area of the farm, which is occasionally used for agricultural purposes.

The proposed project triggers the following listed activities in terms of NEMA, 1998 and the EIA Regulations 2014 (as amended) and therefore requires a basic assessment process to obtain environmental authorization:

GNR 983 Listing Notice 1 Activity 21:

Any activity including the operation of that activity which requires a mining permit in terms of section 27 of the Mineral and Petroleum Resources Development Act, as well as any other applicable activity as contained in this Listing Notice or in Listing Notice 3 of 2014, required to exercise the mining permit.

The Draft Basic Assessment Report (DBAR) with Environmental Management Programme (EMPR), will be available for public comment as follows:

• Mining Permit Application, from 25 November 2024 to 14 January 2025; and

• Water Use License Application (WULA), from 15 November 2024 to 08 February 2025 (if required);

Copies thereof can also be obtained from Greenmined upon request or downloaded from <u>www.greenmined.com</u>. Interested and Affected Parties are invited to provide written comments within the above timelines. Please use <u>WC30/5/1/3/2/10352MP</u> as the reference number when commenting.

By taking part in this process, you hereby consent, in terms of the Protection of Personal Information Act 4 of 2013 ("POPIA"), to the lawful processing of your personal information by Greenmined, which personal information may be used as part of documentation pertaining to the Environmental Authorisation application process. By providing your details and by taking part in his process you authorise such information to be shared for the purpose of this application.

Contact consultant:

Greenmined Environmental, Suite 62, Private Bag X15, Somerset West, 7129 or contact Sonette Smit at 084 585 5706 or Tel (021) 851 2673, (Fax) 086 546 0579, or (email) <u>comments@greenmined.co.za</u>.

Applicant

Nelis Bezuidenhout Power Construction (Pty) Ltd PO Box 129, Blackheath 7580 Tel: 021 907 1374 E-mail: <u>nbezuidenhout@powergrp.co.za</u>

PROOF OF ADVERT PLACED IN THE WITZENBERG HERALD NEWSPAPER ON 15 NOVEMBER 2024

8 | WITZENBERG HERALD | 15 NOVEMBER 2024



Die Witzenberg Herald word uitgegee vir die eienaars, Snyman, Voortrekkerstraat 17D Ceres en gedruk deur Novus Print, Lynxstraat 5, Paarden Éiland. Geen advertensie/redaksio-– nele materiaal mag sonder die verlof van die eienaars volgens Art. 12 (7) Wet op Outeursreg 1978 gereproduseer word nie





WOLSELEY KRIEKET KLUB BESOEK

'n SKITTERENDE onoorwonne honderdtal deur die veelsydige Curtley Cedras, was die naweek se hoogtepunt in Wolseley krieketklub se oorwinning van 130 lopies oor Drakenstein Edu. Beide spanne speel in die Bolandse Promosieliga. Cedras het in winderige toestande met geduld en goeie tegniek Wolseley gehelp om 209/ 8 in 50 boulbeurte aan te teken. Hy het sy honderdtal met die laaste bal van die beurt behaal. Twee kolwers, Rashied September (38) en Jayden Swarts (29), het Curtley goed ondersteun. Vir Drakenstein Edu neem Leighton Abrahams (4/18). Drakenstein Edu gaan hierna kolf maar kan net 'n skamele 79 almal uit aanteken in 25,4 boulbeurte beperk. Die span was in een stadium teen die toue met hul telling op 31/8. Vir Wolseley neem die jeugdige Janeco Adams (4/22) en Shaheen Pietersen (2/5). Tulbagh speel Saterdag 16 November gasheer vir Wolseley.

Gholfspelers vaar goed

DIE jaarlikse Theewaterskloof junior ope het verlede naweek plaasgevind.

De Villiers Herholdt, 'n junior lid van Ceres gholfklub, het sy eerste junior toernooi gewen nadat hy vir Lucenne Willemse van Riverside op die eerste uitspeelputjie geklop het. Beide het na 18 putjies gelyk geëindig.

Gerrit Herholdt, jonger broer van De Villiers, het in die silwerafdeling meegeding en in die derde plek klaargemaak.

Klubkompetisie

Ashley Schroeder het Saterdag die houespel kompetisie met 69 houe gewen. David Cohen was in die tweede plek met 71 houe gevolg deur Charles Basson met 72 houe in die derde plek. Hendry Titus was vierde en FK van Schalkwyk vyfde, beide met tellings van 73 houe.

Novembermaand se klubkompetisies: Op 16 November word 'n beterbal stableford kompetisie aangebied, Op 23 November vind 'n enkel progressiewe stableford kompetisie plaas en op 30 November 'n vierbal alliansie kompetisie.

Jaarvergadering uitgestel Ceres gholfklub se algemene jaarvergadering is verskuif na Woensdag 27 November om 19:00 in die klubhuis.

Tydens die vergadering sal die nuwe bestuur verkies word, ledegeld en speelfooie vir 2025 sal goedgekeur word en 'n klein verandering in die klub se grondwet rakende sesdag-lidmaatskap, moet ook aangeraak word.

Lede moet asseblief vroegtydig laat weet of hulle die vergadering gaan bywoon.

Sosiale gholf

Spelers kan Vrydae vanaf 15:00 deelneem teen R120 vir 9 putjies. Die kompetisieformaat is individuele stableford. Klublede en besoekers kan ook van Maandag tot Donderdag R60 betaal vir 9 putjies en op Sondae R150 vir 18 putjies. Spelers moet die klub skakel by (023) 312-3068 vir besprekings.



Pierre samel geld in vir oudsoldate

DIE tiende Munga bergfietsren oor meer as 1 130 kilometer vanaf Bloemfontein tot op Wellington, vind vanjaar van 27 November tot 2 Desember plaas. In hierdie moordende uithouwedren het fietsryers 120 uur om die afstand te voltooi. Pierre de Jager, wat in 2020 aan sy laaste individuele wedren deelgeneem en dit in 'n skitterende 15de plek in 79:07:00 voltooi het, gaan vanjaar weer die volle wedren ry. Hy wil geld insamel vir oudsoldate van 61 Meg wat finansieël swaarkry. Dit is ook 'n bewusmakingsrit vir PTSD (post traumatic stress disorder). * Donasies kan aan 61 Mech Veterans Association gerig word, Standard Bank rekening 00-329-3661, verwysing: Munga/Pierre/jou naam.




DE VILLIERS Herholdt (links), 'n junior lid van Ceres gholfklub, het die naweek sy eerste junior toernooi gewen. Gerrit Herholdt, jonger broer van De Villiers, het in die silwerafdeling meegeding en in die derde plek klaargemaak.



Notice in terms of the Mineral and Petroleum Resources Development Act, 2002 (Act No 28 of 2002) (MPRDA), the National Environmental Management Act, 1998 (Act 107 of 1998) (NEMA), and the Environmental Impact Assessment Regulations 2014 (as amended), that Power Construction (Pty) Ltd applied for:

- environmental authorization to extract silty sand quartzitic sandstone pebbles from Portion 2 of the Bonne Esperance Farm 83 in Tulbagh, Western Cape Province
- a mining permit in terms of Section 27 of the Mineral and Petroleum Resources Development Act, 2002 (Act No 28 of 2002) to the Department of Mineral Resources.
- a possible water authorisation in terms of the National Water Act, 1998 (Act No 36 of 1998). The proposed mining operation spans approximately 5 hectares over an undisturbed area of

the farm, which is occasionally used for agricultural purposes.



Notice is nereby given in terms of the Environmental Impact Assessment (EIA) Regulations, 2014, under the National Environmental Management Act (No.107 of 1998) ("NEMA"), that the Witzenberg Municipality proposes the development of a 19.5 MW Ceres Solar Photovoltaic (PV) facility within the Witzenberg Municipality, in the Western Cape. The proposed Solar PV Plant triggers Listed Activities in terms of the EIA Regulations Government Notice (GN) R983 of 2014. Therefore, an Environmental Authorisation (EA) is required.

Γhe proposed project triggers the following listed activities in terms of NEMA, 1998 and the EIA Regulations 2014 (as amended) and therefore requires a basic assessment process to obtain environmental authorization:

GNR 983 Listing Notice 1 Activity 21:

Any activity including the operation of that activity which requires a mining permit in terms of section 27 of the Mineral and Petroleum Resources Development Act, as well as any other applicable activity as contained in this Listing Notice or in Listing Notice 3 of 2014, required to exercise the mining permit.

The Draft Basic Assessment Report (DBAR) with Environmental Management Programme (EMPR), will be available for public comment as follows:

- Mining Permit Application, from 25 November 2024 to 14 January 2025; and
- Water Use License Application (WULA), from 15 November 2024 to 08 February 2025 (if required):

Copies thereof can also be obtained from Greenmined upon request or downloaded from www.greenmined.com. Interested and Affected Parties are invited to provide written comments within the above timelines. Please use WC30/5/1/3/2/10352MP as the reference number when commenting.

By taking part in this process, you hereby consent, in terms of the Protection of Personal Information Act 4 of 2013 ("POPIA"), to the lawful processing of your personal information by Greenmined, which personal information may be used as part of documentation pertaining to the Environmental Authorisation application process. By providing your details and by taking part in his process you authorise such information to be shared for the purpose of this application.

Contact consultant:	Applicant:
Greenmined Environmental,	Nelis Bezuidenhout
Suite 62, Private Bag X15,	Power Construction (Pty) Ltd
Somerset West, 7129 or contact	P.O. Box 129,
Sonette Smit at 084-585-5706 or	Blackheath, 7580
Tel: (021) 851-2673, Fax: 086-546-0579, or	Tel: (021) 907-1374
E-mail: comments@greenmined.co.za	E-mail: nbezuidenhout@powergrp.co.za

LOCATION

The proposed Ceres PV facility and associated infrastructure is situated on Portion 85 of the farm Rietvalley 364, 2km away from the Ceres town center. The farm is bounded by farms on the western, northern and eastern direction while the southern portion is bordered by a tarred road.

OPPORTUNITY TO PARTICIPATE

For more information, to register as an Interested and Affected Party (I&AP) or to submit comments, please contact us via email, post, or phone:

E-mail PPP@zutari.com		
Telephone	+27 12 427 2072 / +27 21 526 9400	158
Address	P.O. Box 494, Cape Town, 8000, South Africa	



PUBLIC COMMENT PERIOD: THURSDAY, 14 NOVEMBER 2024 TO MONDAY, 06 JANUARY 2025.

The Draft BAR is available for download at: https://www.zutari.com/ceres-solar-pv-public-participation/

EXAMPLE OF SITE NOTICE

NOTICE OF MINING PERMIT APPLICATION

Notice in terms of the Mineral and Petroleum Resources Development Act, 2002 (Act No 28 of 2002) (MPRDA), the National Environmental Management Act, 1998 (Act 107 of 1998) (NEMA), and the Environmental Impact Assessment Regulations 2014 (as amended), that Power Construction (Pty) Ltd applied for:

- environmental authorization to extract silty sand quartzitic sandstone pebbles from Portion 2 of the Bonne Esperance Farm 83 in Tulbagh, Western Cape Province
- a mining permit in terms of Section 27 of the Mineral and Petroleum Resources Development Act, 2002 (Act No 28 of 2002) to the Department of Mineral Resources.
- a possible water authorisation in terms of the National Water Act, 1998 (Act No 36 of 1998).

The proposed mining operation spans approximately 5 hectares over an undisturbed area of the farm, which is occasionally used for agricultural purposes.

The mining activity is planned to supply construction materials to regional projects, including the Berg and Zen Wind Farms, as well as other infrastructure developments in the Gouda and Tulbagh areas. Earth-moving equipment will be used to excavate the in-situ materials, which will be hauled to an on-site mobile crushing and screening plant for processing into various grades. Once processed, materials will be stockpiled and subsequently transported to clients via tipper trucks. All activities will occur within the boundaries specified in the mining permit.

This project aims to enhance the local construction supply chain, supporting ongoing and future infrastructure projects in the area. By establishing a reliable local source of high-quality construction materials, the borrow pit will help reduce transportation costs, improve efficiency, and contribute to the economic growth and development of the region.

The proposed project triggers the following listed activities in terms of NEMA, 1998 and the EIA Regulations 2014 (as amended) and therefore requires a basic assessment process to obtain environmental authorization:

GNR 983 Listing Notice 1 Activity 21:

Any activity including the operation of that activity which requires a mining permit in terms of section 27 of the Mineral and Petroleum Resources Development Act, as well as any other applicable activity as contained in this Listing Notice or in Listing Notice 3 of 2014, required to exercise the mining permit.

The Draft Basic Assessment Report (DBAR) with Environmental Management Programme (EMPR), will be available for public comment as follows:

- Mining Permit Application, from 25 November 2024 to 14 January 2025; and
- Water Use License Application (WULA), from 15 November 2024 to 08 February 2024 (if required);

Copies thereof can also be obtained from Greenmined upon request or downloaded from www.greenmined.com. Interested and Affected Parties are invited to provide written comments within the above timelines. Please use WC30/5/1/3/2/10352MP as the reference number when commenting.

By taking part in this process, you hereby consent, in terms of the Protection of Personal Information Act 4 of 2013 ("POPIA"), to the lawful processing of your personal information by Greenmined, which personal information may be used as part of documentation pertaining to the Environmental Authorisation application process. By providing your details and by taking part in his process you authorise such information to be shared for the purpose of this application.

The contact consultant is Greenmined Environmental, Suite 62, Private Bag X15, Somerset West, 7129 or contact Sonette Smit at 084 585 5706 or Tel (021) 851 2673, (Fax) 086 546 0579, or (email) comments@greenmined.co.za.

Environmental Consultant & Contact Person	Applicant
Greenmined Environmental (Pty) Ltd	Nelis Bezuidenhout
Sonette Smit	Power Construction (Pty) Ltd
Postnet Suite 62	PO Box 129,
Private Bag X15	Blackheath
Somerset West	7580
7129	Tel: 021 907 1374
Tel: 021 851 2673	E-mail: nbezuidenhout@powergrp.co.za
Fax: 086 546 0579	
Cell: 084 585 5706	
E-mail: <u>comments@greenmined.co.za</u>	
environ environmenta	POWER CONSTRUCTION

PROOF OF SITE NOTICE PLACED ON APPLICATION AREA PORTION 2 OF BONNE ESPERANCE NR 83 FARM FENCE





PROOF OF SITE NOTICE PLACED AT GOUDA PUBLIC LIBRARY





EXAMPLE OF THE DBAR NOTICE SENT TO INFORM THE STAKEHOLDERS, LANDOWNERS AND I&AP'S ON THE 25TH OF NOVEMBER 2024

NOTIFICATION OF STAKEHOLDERS

Contact Person	Organisation
Dr Johan Leibbrandt	Drakenstein Local Municipality
Mrs Catherine Maria Jacobs	Drakenstein Local Municipality Ward 31 Councillor
Mr Henry Prins	Cape Winelands District Municipality
Case Officer	Heritage Western Cape
Ms Sharon February	Cape West Coast Biosphere Reserve
Mr I Adams	Cape Nature Scientific Services: Land Use Advice
Mr Cor Van Der Walt	Department of Agriculture WC
Mr Mashudu Murovhi	Department of Water and Sanitation Provincial Office
Mr Solly Fourie	Department of Economic Development and Tourism
Mrs Adri LaMeyer	Department of Environmental Affairs and Development Planning
Dr. Robert Macdonald	Department of Social Development
Feroza Albertus	Dept of Forestry, Fisheries and the Environment

Contact Person	Organisation
Provincial Manager	Department of Labour Western Cape Provincial Office
Mr Lubabalo Mbekeni	Department of Rural Development and Land Reform
Ms Nicole Abrahams	SANRAL
Ms Vanessa Stoffels	Department of Transport and Public Works
Refer to Heritage Western Cape Section	South African Heritage Resources Agency

Proof of comments will be submitted with the Final Draft Basic Assessment Report

NOTIFICATION OF LANDOWNER, SURROUNDING LANDOWNERS, AND OTHER I&AP'S

Organisation / Farm Name	Contact Person
Portion 2 of Farm Bonne Esperance Nr 83 (application area) Bonne Esperance Nr 83 Portion 1 Farm Nayoth Nr 458	Mr A du Plessis
Saron Nr 40	Drakenstein Municipality - Dr Johan Leibbrandt
Portion 4 of Bonne Esperance Nr 83	Graskloof FamilieTrust
Farm 397	Blue Falcon 140 Trading Pty Ltd

Proof of comments will be submitted with the Final Draft Basic Assessment Report